

PRODUCT DATA SHEET

Discover™

EXTEND MAPINFO PROFESSIONAL WITH GEOSPATIAL CAPABILITIES DESIGNED SPECIFICALLY FOR THE NATURAL RESOURCES INDUSTRY

Product Overview

DiscoverTM is the desktop Geograpical Information System (GIS) designed especially for the geosciences, providing the comprehensive GIS toolbox you need to effectively compile, visualise, analyse and map spatial geosciences data. Discover with MapInfo® Professional is the GIS application of choice for geologists, engineers, exploration teams, hydrologists and environmental scientists worldwide.

Maximise the Value of Your Data

More than in any other industry, Natural Resources businesses rely on technical data to successfully locate, evaluate and develop primary assets. A lot of money is spent to acquire this business-critical data so you need to ensure you get the full value from your investment by using the right software. Discover does this by integrating data from multiple sources in a unified geospatial environment and then providing your specialists with leading-edge analytical tools in a powerful, yet easy-to-use, framework.

Unlock the Power of MapInfo Professional

With its extensive range of features purpose-built for geosciences applications, Discover unlocks the power of MapInfo Professional for geologists and other geoscience professionals. Combined, they deliver a perfect balance of general purpose GIS functionality and specialised geoscience capabilities.

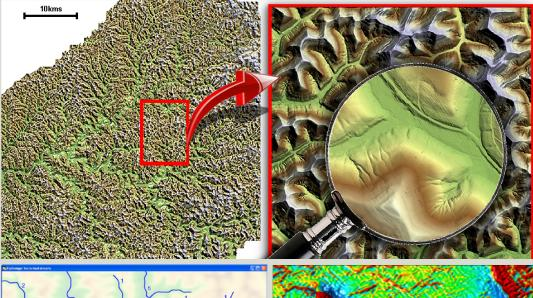
BENEFITS

- Seamless integration of geochemical, geological, environmental, geophysical, drilling and cartographic datasets into a single environment
- Extensive analytical capabilities for temporal, geostatistical, graphical and spatial trend identification and data normalisation
- Create and analyse detailed drillhole crosssections
- Advanced grid interpolation and manipulation capabilities, including massive grid support
- Supercharge MapInfo Professional with a massive range of productivity tools.



PRODUCT DATA SHEET

DISCOVER IS THE ESSENTIAL GIS TOOLBOX FOR THE EXPLORATION INDUSTRY
- FROM REGIONAL EVALUATION AND INITIAL TENEMENT ACQUISITION,
THROUGH TO DETAILED PROSPECT-SCALE DRILLING AND MINERALISATION
MODELLING.

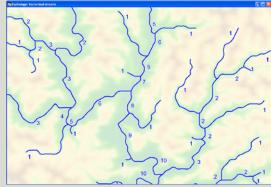



Discover provides a comprehensive set of surface gridding tools for interpolating, contouring and analysing data, such as geochemical, geophysical, hydrological, meteorological, topographic, chemical or environmental surveys:

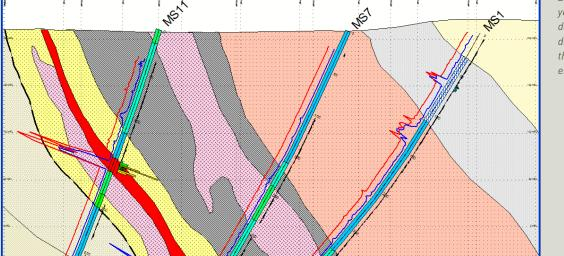
Top: Interpolate and manipulate high-resolution continental-scale LIDAR topographic data

Bottom left: Feature rich catchment and stream analysis capabilities

Bottom right: Advanced grid filtering techniques.







Discover's feature packed Drillhole module enables you to visualise and perform detailed analyses of boreholes, drillholes and trenches within the MapInfo Professional environment.

The One-Stop GIS Shop!

Discover boosts the data handling capabilities of MapInfo Professional, adding support for over one hundred further industry-standard formats. These include advanced functionality such as image rectification and re-projection, batch ECW import, vector import and conversion (such as the GPS eXchange and Google Earth formats) and database connectivity (e.g. DataShed and AcQuire).

Your Field Data is a Substantial Investment: Discover Can Help You Maximise its Value

The detailed analysis and comparison of relationships between geochemical, structural and temporal datasets can add significant value to your data, increasing the chances of exploration success. With Discover, a wealth of advanced analytical functionality is at your fingertips, allowing varied datasets from multiple sources to be assessed dynamically in statistical, spatial, temporal, geostatistical and graphical views.

Are High-Resolution Terrain, Geochemical or Geophysical Surface Models Part of Your Project?

Is trend and anomaly identification in environmental and geochemical datasets important? Do you need to perform detailed terrain analyses for flood risk or engineering assessments using LIDAR or SRTM datasets? Discover provides a comprehensive and powerful set of surface interpolation, modification and analysis tools, equally capable whether you are working at the local prospect or continental scales.

Confidently Integrate Your Drilling Program with Spatial Datasets

With Discover, boreholes, drillholes and trenches can all be visualised and analysed accurately within the MapInfo Professional environment. Quickly and easily generate informative log, plan and sectional views, and effortlessly update these en-masse when new drilling is conducted.

The true spatial context of all data is maintained, allowing the overlay and incorporation of other GIS datasets, such as geological and regolith mapping, 3D wireframe and block models and interpolated geochemical surfaces, as well as terrain and pit models.

Productivity

Encom Discover provides a rich set of productivity tools enhancing the experience of any MapInfo Professional user as well as a range of specialised utilities for geoscientists, making both complex and repetitive tasks easy to perform.

For instance, efficient data capture and creation, whether from imaged historical data or field work, can save considerable time whilst increasing the value and usefulness of your data. Discover can facilitate this, with tools that automatically create geological polygons from digitised linework, on-the-fly field validation during data capture, as well as user-defined object style libraries.

Once you've used Discover's productivity tools, you'll wonder how you ever survived without them!

2013 New Features

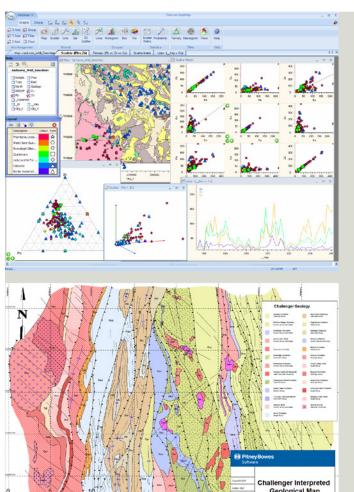
- Supports MapInfo Professional version 12.0
- Discover 2013 features
 valuable new Drillhole
 capabilities, including an
 Alpha/Beta structural
 measurement converter, and
 a new downhole table Merge
 tool. The enhanced Drillhole
 Compositing tool also includes
 a more streamlined and
 intuitive workflow.
- Large raster images (>200MB)
 as well as high-resolution
 ECW imagery can now be
 Reprojected and Clipped with
 the indispensable Images
 module.
- Extensive additions to the new and rapidly evolving Data Entry module, including:
 - interactive digitisation and fast processing of Structural Symbols
 - support for data entry into multiple tables in the one session
 - new grouped/hierarchical picklists for easy handling / browsing of long picklists
 - incorporation the complete capabilities of the ColourMap module.



Professional Map Production

Professional map production is a breeze with Discover. Automatically create correctly scaled and sized layouts for your desired page size, with titleblocks, scalebars and map grids. Batch create and print multiple map layouts from a series of map sheet boundaries covering a region, with auto-generated location indexes.

PRODUCT DATA SHEET



Analyse temporal and multivariate trends with an extensive range of dynamic and interactive graph types and capabilities.

Effortless professional quality map production is a breeze with an intuitive wizard and a rich range of functionality.

Specifications

Discover 2013 requires MapInfo Professional version 10.5 or later. Supported Operating Systems:

- Windows® XP Professional 32-bit Service Pack 3 (SP3)
- Windows® 7 SP1 32-bit or 64-bit
- Windows® 8 32-bit or 64-bit.

For more information visit us online: www.pbencom.com

ASIA PACIFIC/AUSTRALIA

+61.2.9437.6255

pbsoftware.australia@pb.com pbsoftware.singapore@pb.com **UNITED STATES**

+1.800.327.8627

pbsoftware.sales@pb.com

EUROPE/UNITED KINGDOM

+44.800.840.0001

pbsoftware.emea@pb.com

CANADA

+1.800.268.3282

pbsoftware.canada.sales@pb.com



Every connection is a new opportunity™

